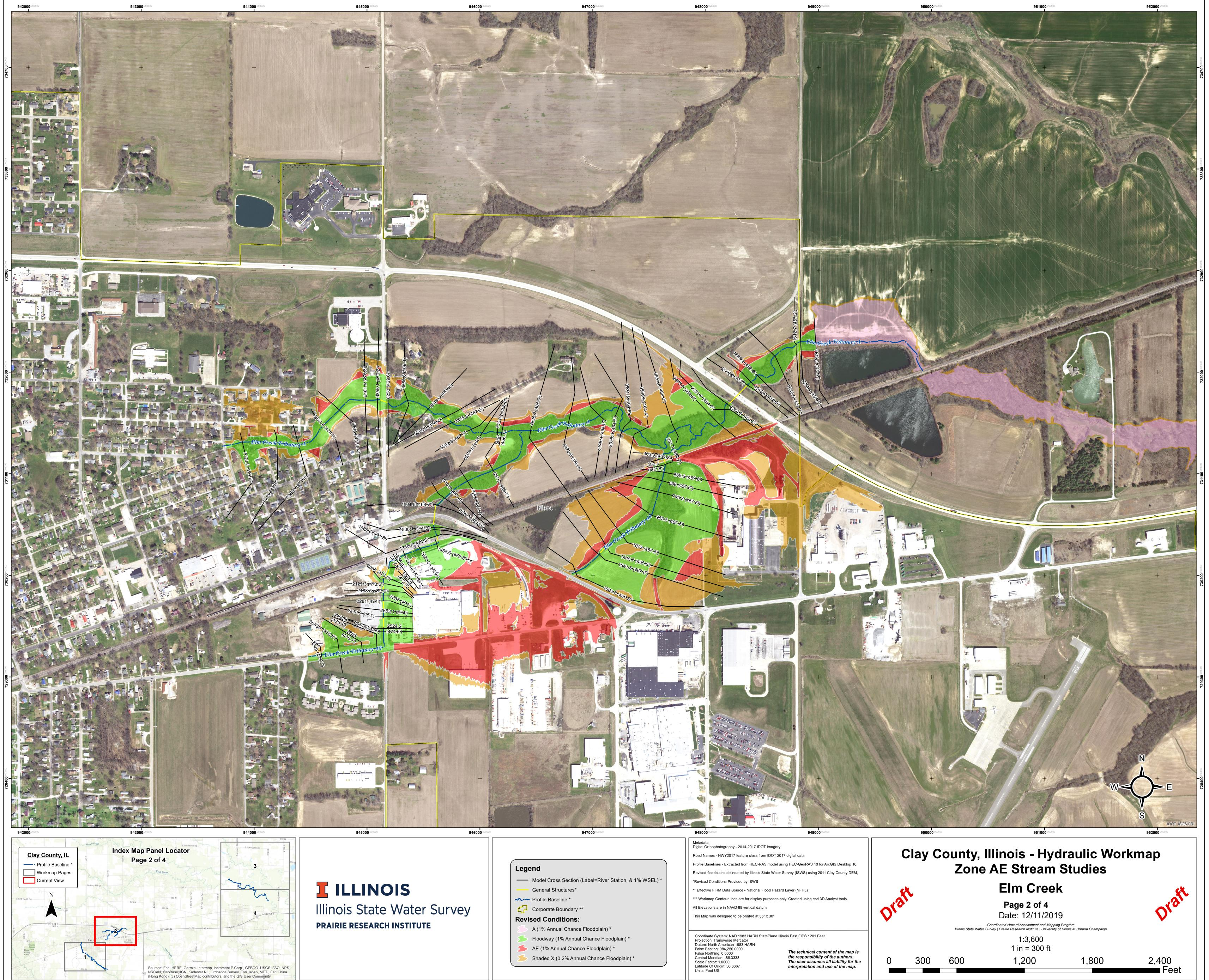


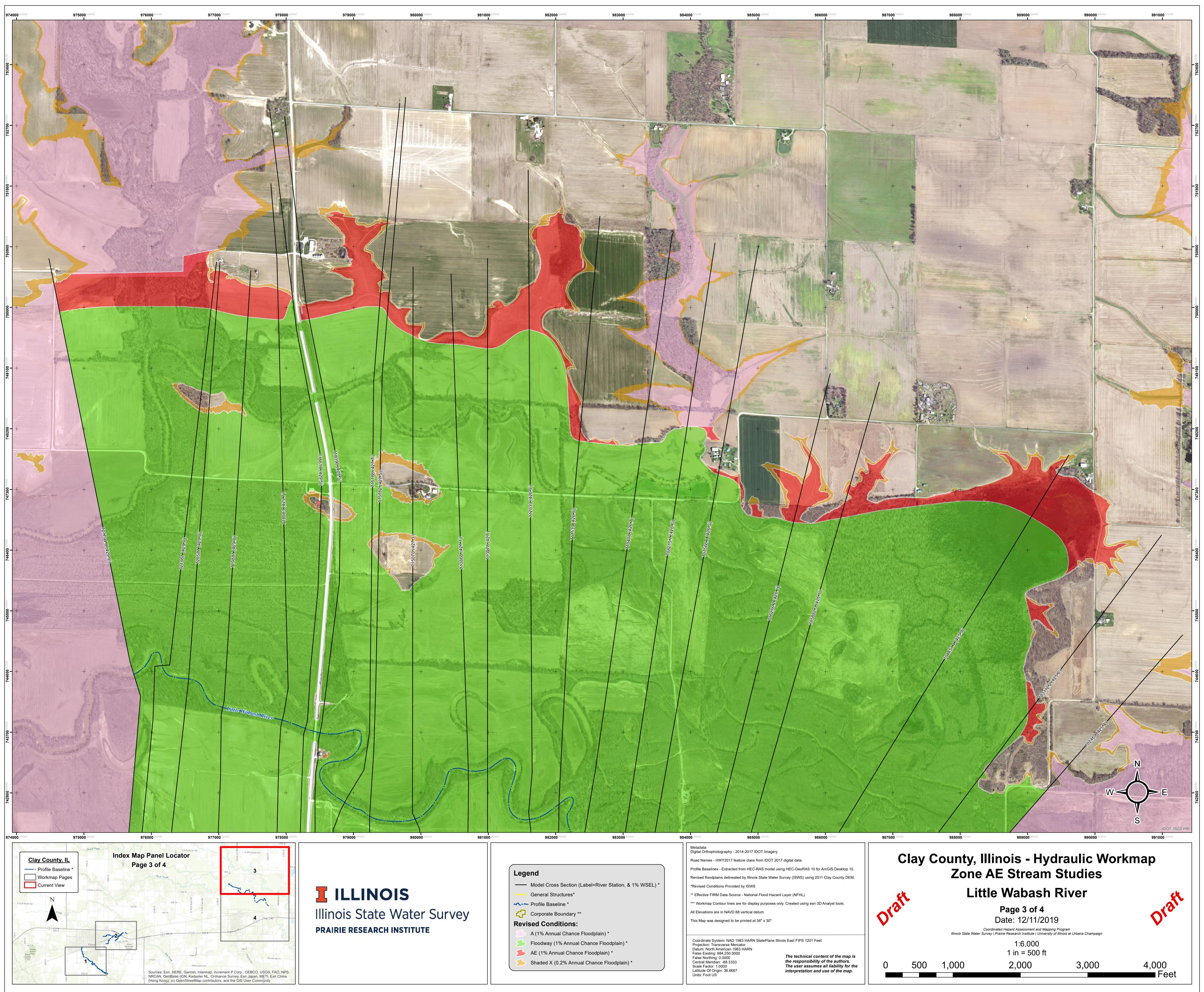
Sources: Esri, HERE, Garmin, Intermap, increment P Corp., GEBCO, USGS, FAO, NPS, NRCAN, GeoBase, IGN, Kadaster NL, Ordnance Survey, Esri Japan, METI, Esri China (Hong Kong), (c) OpenStreetMap contributors, and the GIS User Community

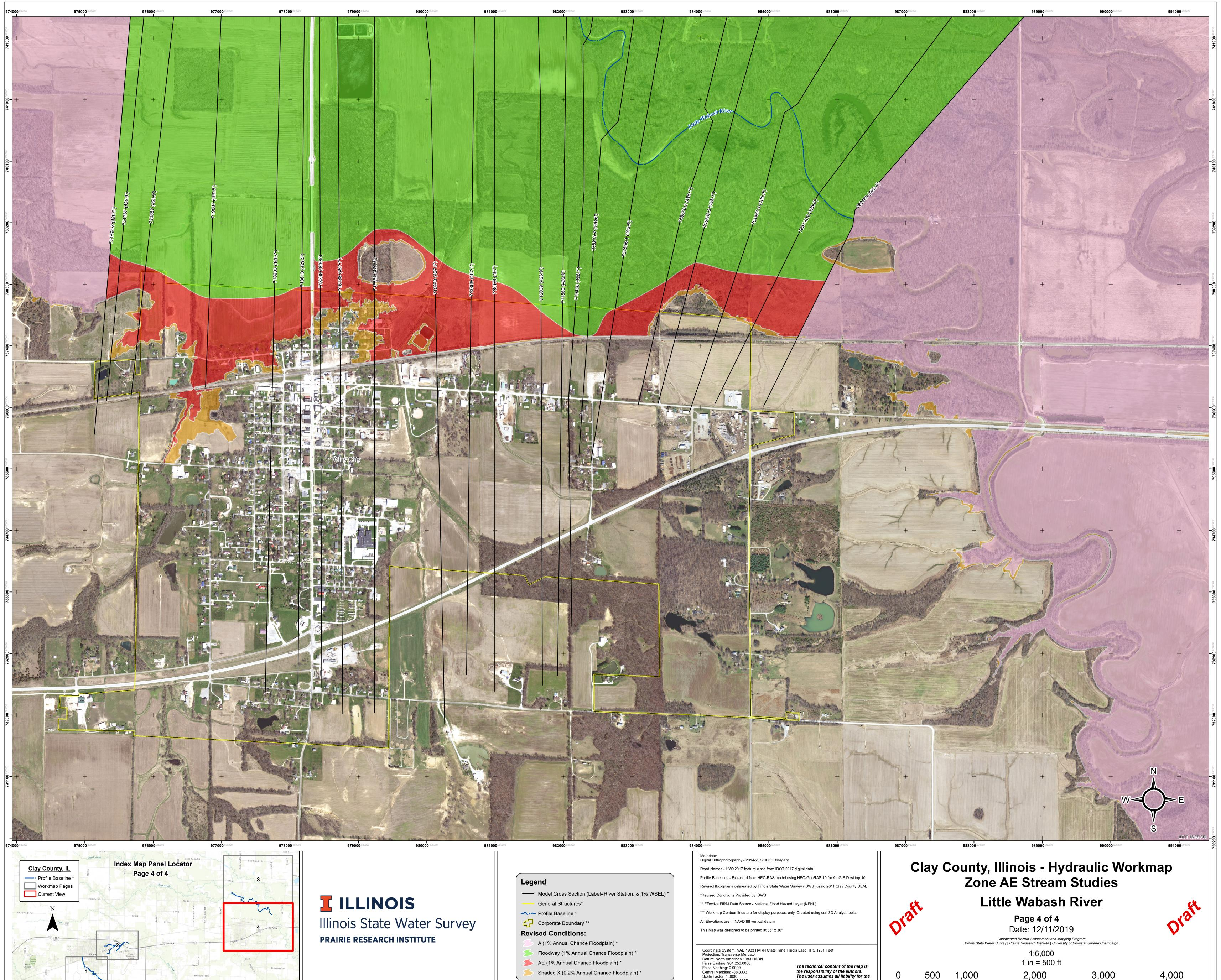
Shaded X (0.2% Annual Chance Floodplain) *

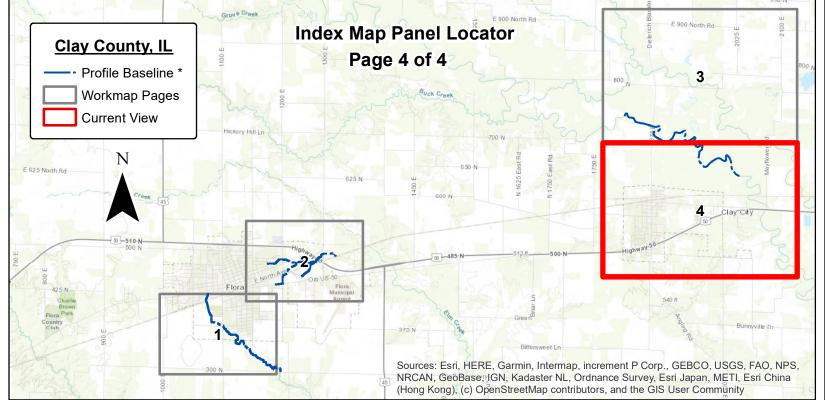
interpretation and use of the map.

Feet









Projection: Transverse Mercator Datum: North American 1983 HARN False Easting: 984,250.0000 False Northing: 0.0000 Central Meridian: -88.3333 Scale Factor: 1.0000 Latitude Of Origin: 36.6667 Units: Foot US interpretation and use of the map.

Feet