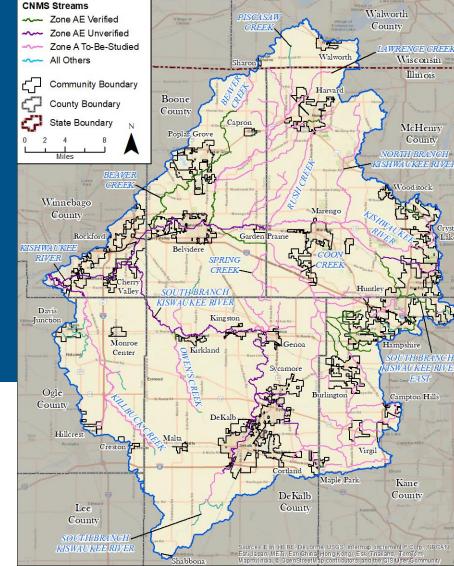


Kishwaukee River HUC 07090006 Watershed FEMA Risk MAP Discovery Meeting November 7 & 8, 2018

Mary Richardson CFM Sally McConkey P.E., CFM Curt Abert Lisa Graff GISP, CFM Brad McVay GISP, CFM Zoe Zaloudek GISP, CFM



RiskMAP Increasing Resilience Together

ILLINOIS Illinois State Water Survey prairie research institute



Risk MAP (Mapping, Assessment, Planning)

Through collaboration with State, Local, and Tribal entities, Risk MAP will deliver <u>quality data</u> that increases <u>public awareness</u> and leads to <u>action that</u> <u>reduces risk</u> to life and property









Risk MAP process (3-5+ years)

- Discovery communities identify flood study needs and provide local data
- Discovery Map; Study and Geospatial data provided to communities via web site
- *Data Development* communities asked to provide feedback on planned flood studies and methods; hydrologic and hydraulic models developed with draft flood inundation mapping
- Flood Risk Review Meeting communities review draft maps and models and provide feedback
- Preliminary Flood Insurance Study and Maps distributed to communities for comment
- Open House Meeting and Community Official Meeting review preliminary studies and maps, review due process
- *Comment Period* for Preliminary Flood Insurance Study and Maps 30 days
- Appeal Period for Preliminary Flood Insurance Study and Maps 90 days
- *Comments and Appeals Resolved* written communication to communities
- *Final Flood Insurance Study and Maps* provided to communities with notification regarding adoption (6 months to adopt)
- *Flood Insurance Rate Map and Study* effective for flood insurance and floodplain management **FEMA**

Discovery Meeting Goals



- Provide information about watershed, floodplain management & mitigation resources
- Gather information on flood study and mapping needs
- Start a dialogue with watershed stakeholders

Today's Meeting has two parts: Presentations & Breakout session for one on one discussions





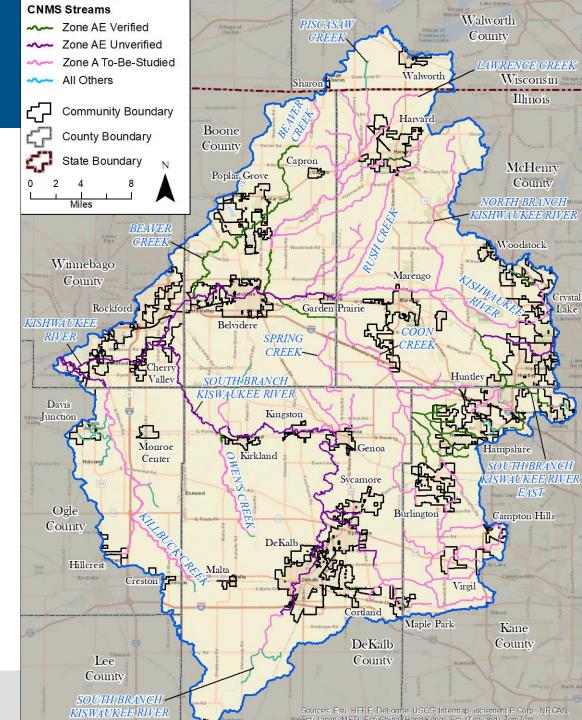
FEMA Risk MAP: watershed basis

- Identify flood hazards
- Raise flood awareness
- Encourage mitigation actions to increase resilience and reduce flood risk

Kishwaukee Watershed

FEMA

8 counties50 communities740 miles of streams with SFHA



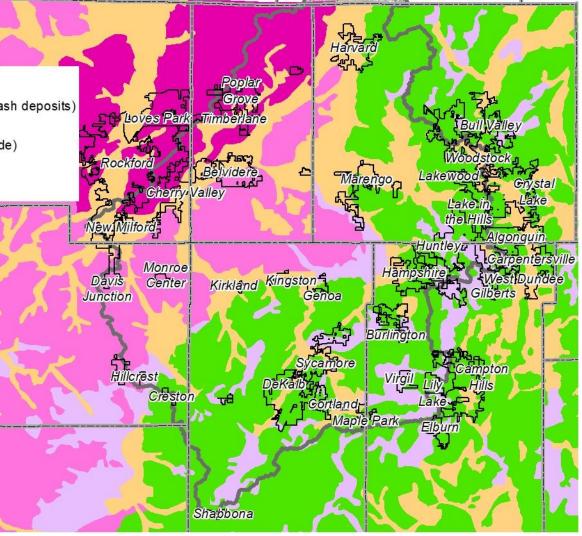
Regional Geology – shaped by ice and water

Quaternary Geology

Formation

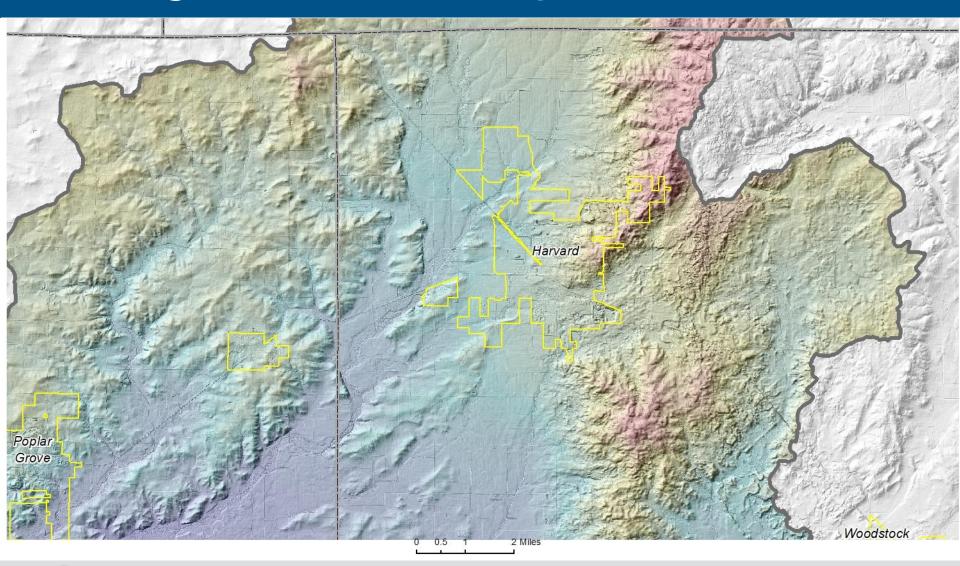
Cahokia and/or Henry (stream and outwash deposits)
Equality (lake deposits)
Wedron Group (Wisconsin Glacial Episode)
Winnebago (Illinois Glacial Episode)
Glasford (Illinois Glacial Episode)

0 1 2 3 4 Miles





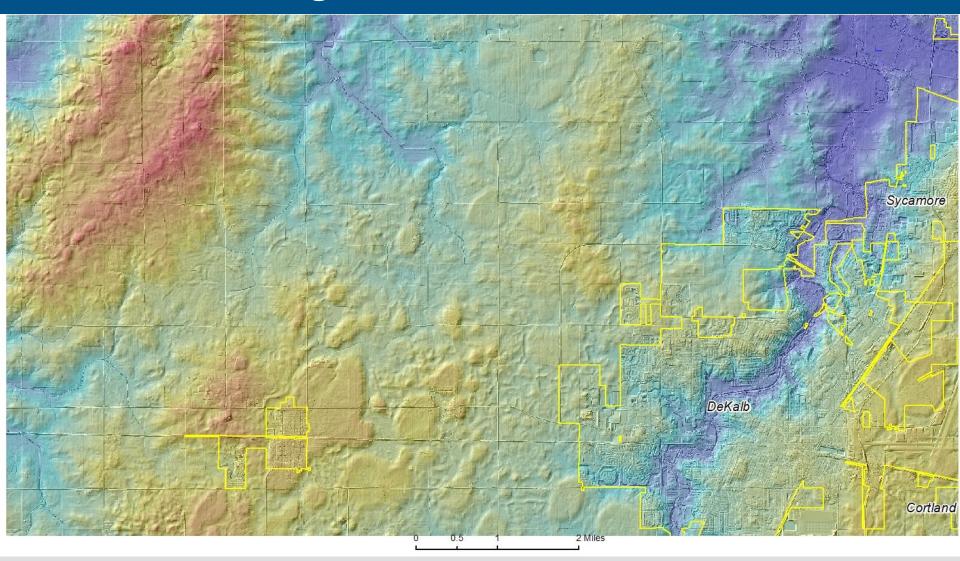
Glacial meltwater deposits sand ⁷ and gravel outwash plains







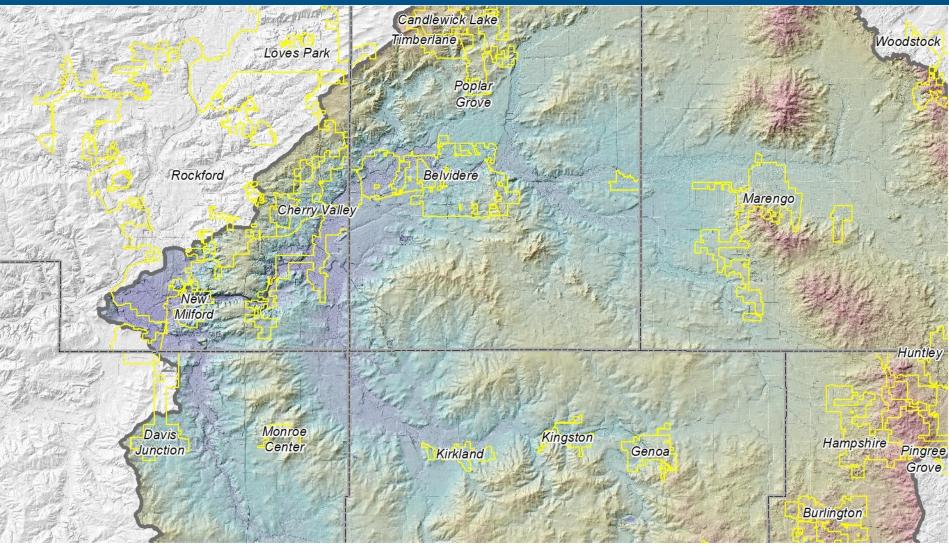
Ice-walled glacial lakes







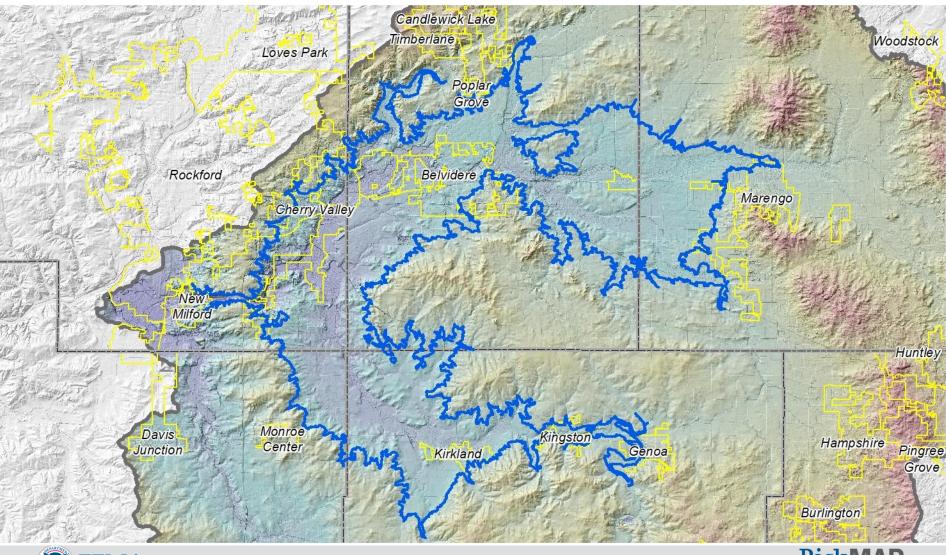
Kishwaukee River outlet







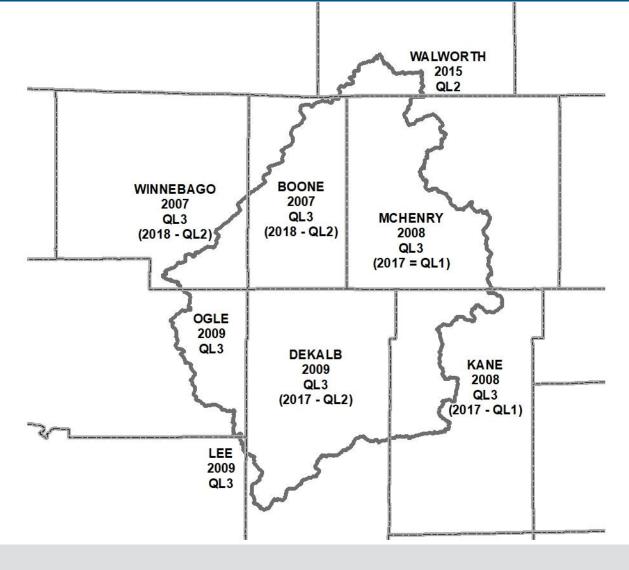
Kishwaukee River outlet







County Lidar date and quality





11

Basic FIRM Terms: SFHA, Zone AE, Zone A and Zone X

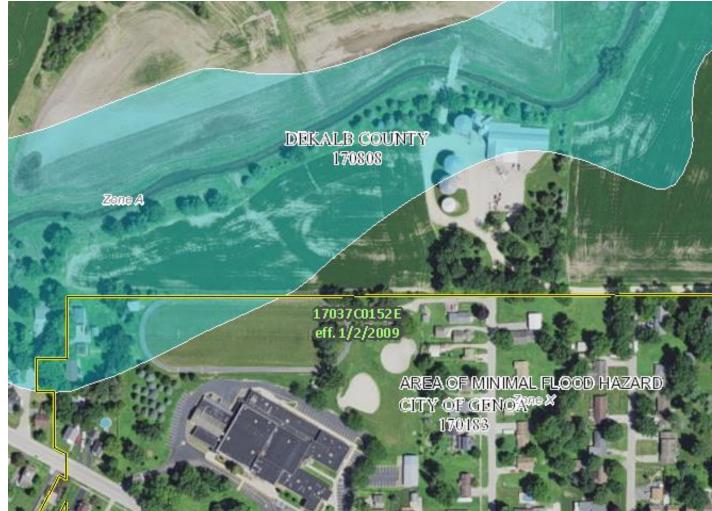
- SFHA: Special Flood Hazard Area (generic term for floodplains shown on a Flood Insurance Rate Map)
- Zone AE: Areas subject to inundation by the 1-percent-annual-chance flood event determined by detailed methods. BFEs are shown within these zones.
- Zone A: Areas subject to inundation by the 1-percent-annual-chance flood event. Because detailed hydraulic analyses have not been performed, no Base Flood Elevations (BFEs) or flood depths are shown.
- Zone X: (shaded) Moderate risk areas within the 0.2-percent-annualchance floodplain, areas of 1-percent-annual-chance flooding where average depths are less than 1 foot, areas of 1-percent-annual-chance flooding where the contributing drainage area is less than 1 square mile, and areas protected from the 1-percent-annual-chance flood by a levee. No BFEs or base flood depths are shown within these zones.





Basic Map Terms: SFHA, Zone A

Zone A Areas subject to inundation by the 1percent-annualchance flood event. Because detailed hydraulic analyses have not been performed, no Base Flood Elevations (BFEs) or flood depths are shown.





Basic Map Terms: SFHA, Zone AE and Zone X

Zone AE

- BFEs have been established based on an engineering study performed to determine how high the water will rise
- 0.2%, 1%, 2%, 4% and 10% annual chance flood events





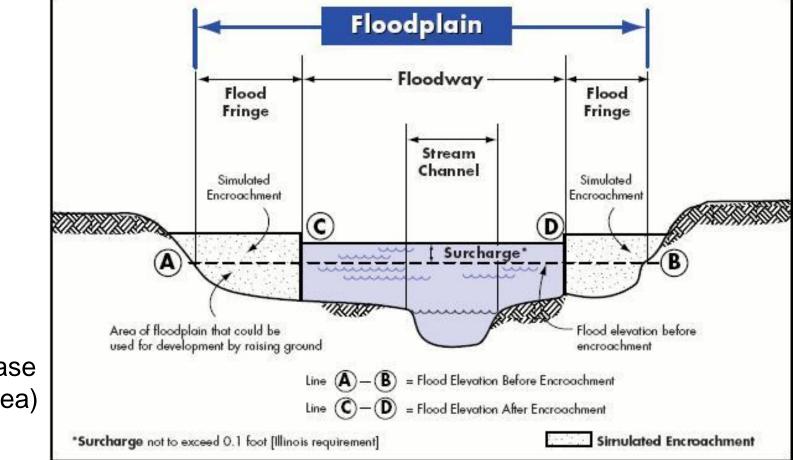
Floodway

Illinois Floodway

< 0.1 foot elevation increase

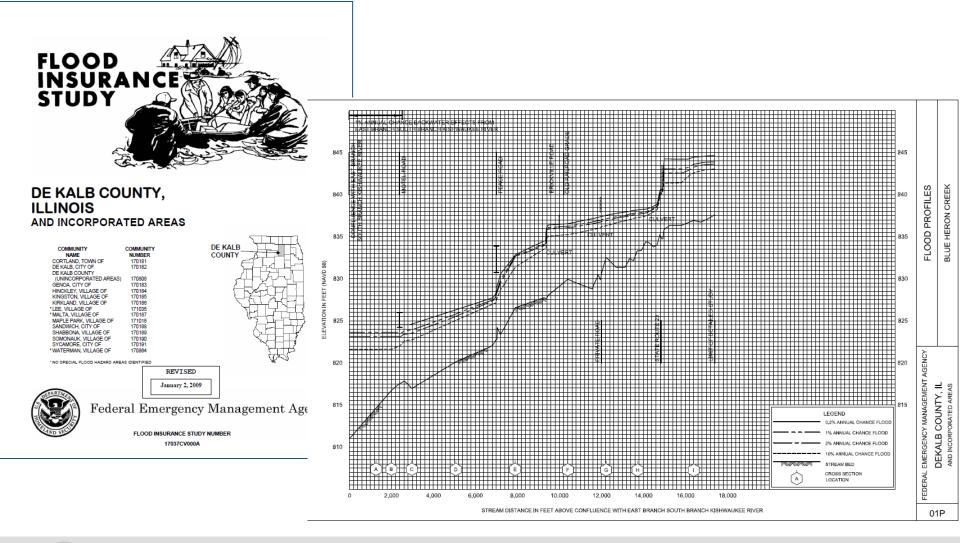
< 10% avg. velocity increase

< 10% decrease in storage (area)





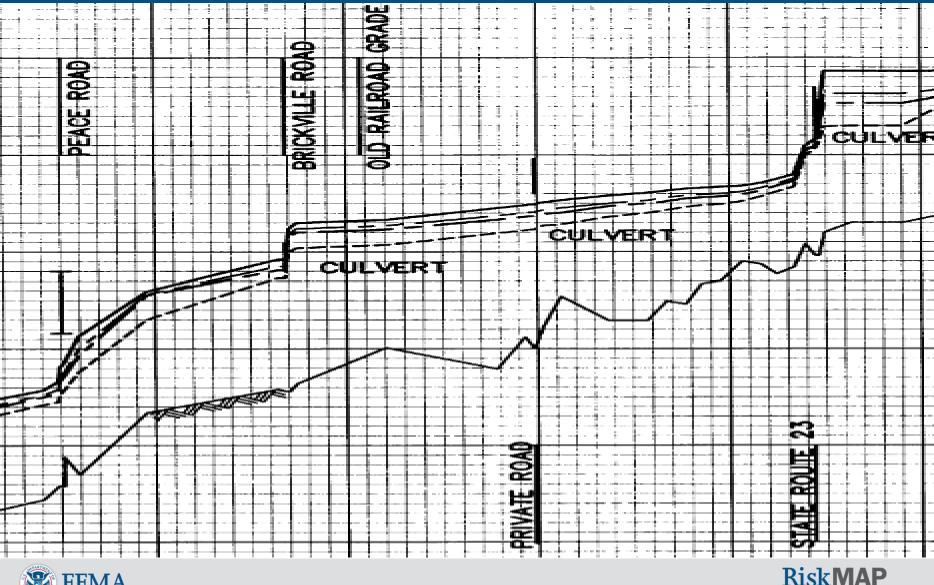
Flood Insurance Study







FIS profile





17

FEMA's Toolbox



Increasing Resilience Together

The National Flood Insurance Program (NFIP)

A voluntary program based on a mutual agreement between the Federal government and the local community:

In exchange for adopting and enforcing a floodplain management ordinance, Federally-backed flood insurance is made available to property owners throughout the community.





FEMA training: http://training.fema.gov/EMI/

EMERGENCY MANAGEMENT INSTITUTE NATIONAL EMERGENCY TRAINING CENTER • EMMITSBURG, MD 21727




Course: E0273 Managing Floodplain Development through the National Flood Insurance Program

> 2019 Course Dates: March 18-21 June 17-20 August 26-29





NFIP State Coordinator



Paul Osman

Illinois Department of Natural Resources, Office of Water Resources Springfield, IL

Paul.Osman@Illinois.gov

Marilyn Sucoe Illinois Department of Natural Resources, Office of Water Resources Bartlett, IL

Marilyn.Sucoe@Illinois.gov





Kishwaukee River Watershed Community NFIP Participation (as of 10/31/2018)

- All but 7 communities participate, 5 do not have SFHA
- Village of Timberlane (Boone Co) and Village of Bull Valley (McHenry) do not participate and have SFHA

Number Policies (community totals)	Total Coverage	Total Premium	Total Claims (1978- Oct 2018)	Total Paid (1978- Oct 2018)
2329	\$473,109,900	\$2,899,180	2740	\$28,852,161

CIS Insurance Report 31Oct2018





Community Rating System (CRS)



- FEMA National Flood Insurance Program Administered by ISO (Insurance Services Office)
- Recognition for Going Above and Beyond Minimum NFIP Standards with Reduce Flood Insurance Premiums
- Voluntary Program with Community Activities for Point Accumulation
- Based on a 10 Class System. 500 Points & 5% Discount / Class
- Local Floodplain Management Program More Organized.
- Free Technical Assistance for Certain Activities
- Better Educated Public
- Reduced Flood Damage and Faster Recovery









Community Rating System (CRS)

Community Name	CRS Status
Village of Carpentersville, Kane Co.	6
Village of Lake-in-the-Hills, McHenry Co.	6
City of DeKalb, DeKalb Co.	7
City of Sycamore, DeKalb Co.	7
Village of Hampshire, Kane Co.	7
Ogle County	7
McHenry County	8
City of Woodstock, McHenry Co.	10





Premium Discounts



<u>Class</u>	Points	SFHA	Non-SFHA
1	4,500	45%	10%
2	4,000	40%	10%
3	3,500	35%	10%
4	3,000	30%	10%
5	2,500	25%	10%
6	2,000	20%	10%
7	1,500	15%	5%
8	1,000	10%	5%
9	500	5%	5%
10		0	0





Lou Ann Patellaro

lpatellaro@iso.com

954-651-5021









FEMA's Toolbox





Increasing Resilience Together

FEMA Pre-Disaster Mitigation Grant Program & Flood Mitigation Assistance Grant Program

- Fiscal Year (FY) 2018 application period is October 1, 2018 through January 31, 2019.
- Note: Applications due to IEMA Dec 18, 2018
- The Notice of Funding Opportunity (NOFO) is posted on <u>www.Grants.gov</u>.
- <u>https://www.fema.gov/pre-disaster-mitigation-grant-program</u> (\$235,200,000 FFY2018; 75%Federal:25%Local)
- https://www.fema.gov/flood-mitigation-assistancegrant-program (\$160,000,000 FFY2018; 75%Federal:25%Local)
 RiskMAP



Sam AL-Basha State Hazard Mitigation Officer 1035 Outer Park Springfield, IL 62704-4462 217/785-9942 sam.m.al-basha@illinois.gov





Hazard Mitigation Plan Status

	ΝΗΜΡ		
Community Name	Expiration Date		
Boone County	2020		
DeKalb County	2018		
Kane County	2020		
Lee County	No plan		
McHenry County	2021		
Ogle County	2015		
Winnebago County	2019		
Walworth County, WI	Update in progress		



Mitigation Ideas



Mitigation Ideas

A Resource for Reducing Risk to Natural Hazards

January 2013



- Drought
- Flood
- Erosion
- Earthquake
- Tornado
- Hail
- Lightning
- Extreme Temperature
- Severe Winter weather





Mitigation Action Tracker (MAT)

- The Mitigation Action Tracker (MAT) is a Web-based tool used to capture, store, organize and track mitigation actions.
- Community officials are encouraged to utilize this tool as a resource for organizing and tracking potential mitigation actions in their community.
- Mitigation actions will be entered as part of our follow up work after Risk MAP Discovery meetings.





32

FEMA's Toolbox



Increasing Resilience Together

Kishwaukee River Watershed Discovery: www.illinoisfloodmaps.org

ILLINOIS FLOODMAPS

.ORG

Go to <u>www.illinoisflood</u> <u>maps.org</u> Select *Outreach* then *Kiswaukee*

Kishwaukee Watershed Discovery

As part of FEMA's Flood Risk Mapping, Assessment and Planning (Risk MAP) program, the ISWS will be working with communities across the Kishwaukee River Watershed to develop a more accurate understanding of their flood risk.

For your convenience with scheduling, we will be holding three separate meetings. The same information will be presented at all meetings. The information exchanged between the ISWS and the communities within your watershed during Discovery will improve our understanding of your flood risk, mapping needs, mitigation planning, and communication needs.

We encourage you to attend because local involvement is respected, and is essential to this project. Please note that these meetings are intended for community officials and are not for the general public.

November 7, 2018 1:30 pm - 3:30 PM Sycamore City Library 103 E. State Street Sycamore, IL 60178

November 8, 2018 9:30 AM - 11:30 PM Huntley Village Hall Board Room 10987 Main Street Huntley, IL 60142

November 8, 2018 1:30 PM - 3:30 PM Belvidere City Hall 401 Whitney Blvd. Belvidere, IL 61008

Discovery Materials

· Links to Discovery-related websites

Interactive Map

- This interactive map allows Discovery comments to be entered directly into the Discovery database.
- · There is an instructional video and FAQ/help page for using the interactive map.
- A password will have been provided with the Discovery meeting invitation; please contact mjr@illinois.edu
 if you need access but did not receive a meeting invitation.



Outreach -

DFIRMs -

This watershed covers an area of approximately 1,257 square miles, and includes waterways that flow across seven counties in northern Illinois.

Services -

MT-2 LOMR



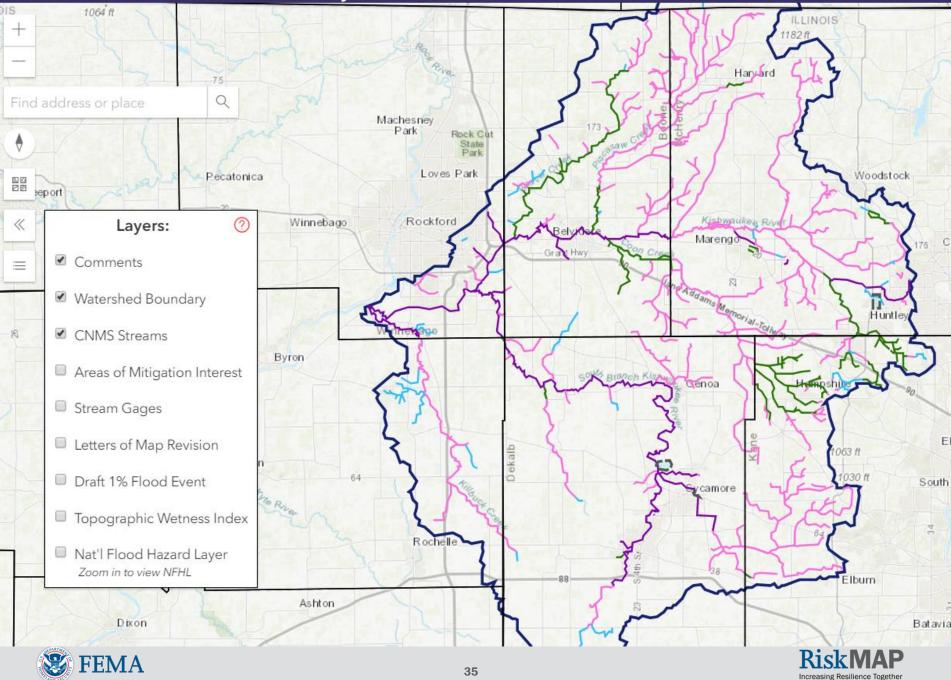
Kishwaukee River at flood stage

The average width of the Kishwaukee River is 80 feet with a gradient of 1.5 feet per mile. The river flows unimpeded from its source to the Rock River, except for a small dam at Belvidere. Since 1970 there has been a significant jump in the average annual flow in the Kishwaukee Basin, with more than a 50% increase over previous average flows.

Increasing Resilience Together

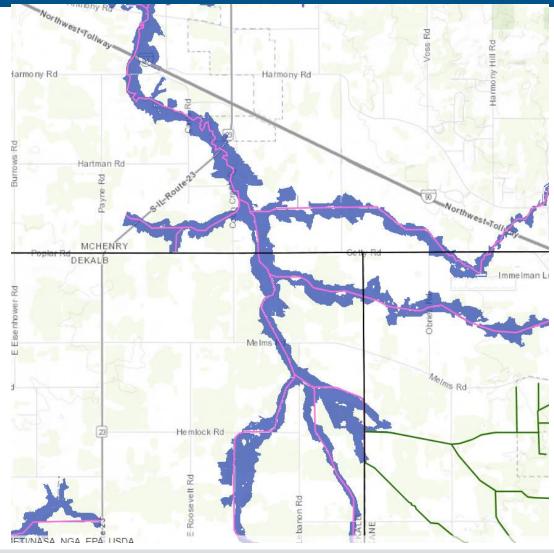


Kishwaukee Watershed Discovery 🚳 🖵 👁



Draft 1% Flood Event for current Zone A

- Very approximate methods used to map floodplain for 1% flood event
- Compare to current Zone A areas on FIRMs
- What might change: increase /decrease

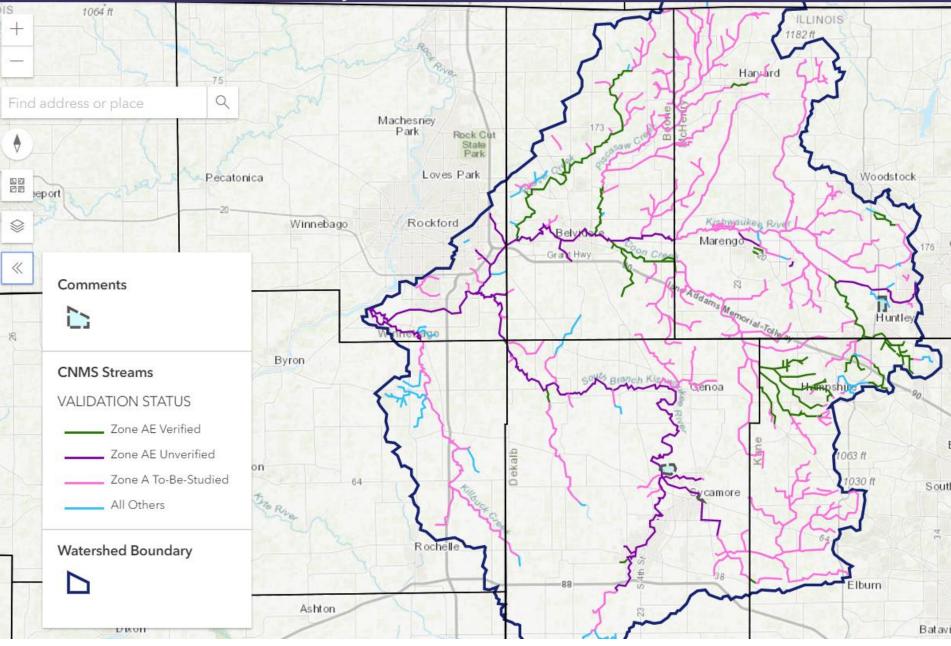


Increasing Resilience Together

36



Kishwaukee Watershed Discovery @ 🖵 📀







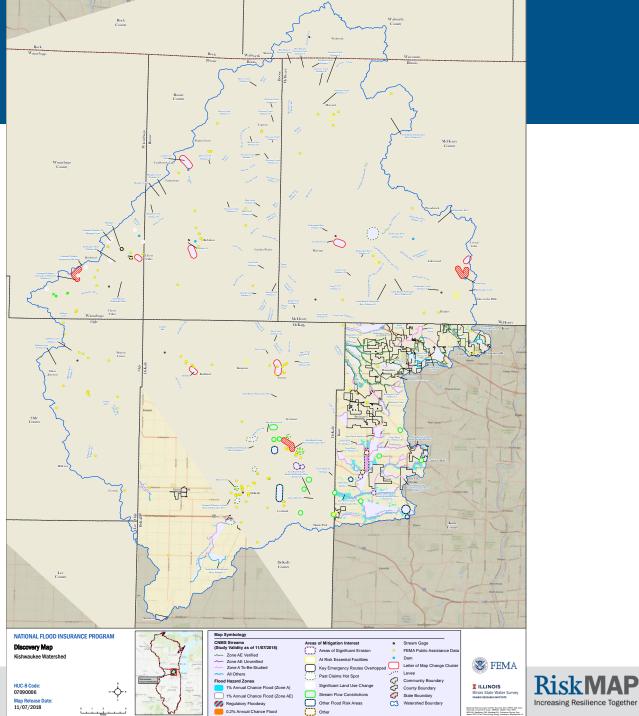
Gather information on flood study and mapping needs

- streams where the effective study/ mapping does not reflect existing conditions
- streams where base flood elevations are needed
- areas of growth where more detailed flood study data is needed
- available technical data to support hydrologic and hydraulic studies
- restrictive bridges, culverts or other structures
- overtopped roads
- dams
- areas of stream erosion
- Ievees and Ievee like structures and failures
- locations of critical facilities
- areas of mitigation interest
- flood photos, high water marks, reports of past flooding





Discovery Map





Discovery Map Symbology

Map Symbology

CNMS Streams (Study Validity as of 11/07/2018)

- Zone AE Verified
- Zone AE Unverified
- Zone A To-Be-Studied
- All Others

Flood Hazard Zones

1% Annual Chance Flood (Zone A)



- 1% Annual Chance Flood (Zone AE)
- 💋 Regulatory Floodway
 - 0.2% Annual Chance Flood





Discovery Map Symbology

Areas of Mitigation Interest



Areas of Significant Erosion



At Risk Essential Facilities



Key Emergency Routes Overtopped

Past Claims Hot Spot



Significant Land Use Change



Stream Flow Constrictions



Other Flood Risk Areas

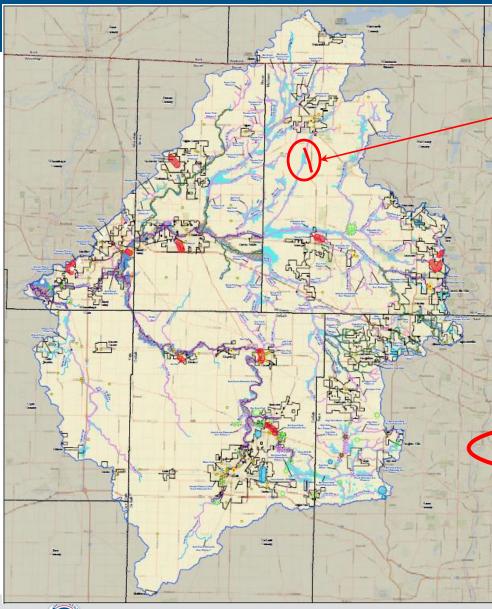


Other





Break out Session – Discovery Maps



	liver Watershed g Comment Form #2					
Please, provide the following information:		Date:				
Name:		1				
Community/County:						
E-mail:	Phone:					

Explain your comment below and attach any supporting documents/materials. Mark the location of your comment on the map by circling the area and writing the comment form number near the circle. If you have **more than** one comment, please use **multiple** forms and give each comment a **unique** identifier.

Check Comment Subject: Technical Data for Consideration Historic Flood Information Levee Name: Dam Name: Owner: Owner: Non-Levee Embankments At-Risk Essential Facilities Name: Owner: Planned or Recent Project Area/LOMR Stream Flow Constriction (including ice jams) Overtopped Road During Flooding Events Development (past, current, or future within 5 yrs.) Areas of Mitigation Success Stream Flow Constriction (including ice jams) □ Significant Riverine Erosion Other Flood Risk Area General Comment on Work Map presented □ Other

 comment Marked on:

 Discovery Map # ______
 DFIRM Panel # ______
 Other ______



Next Steps for Discovery

- Submit comments and data ongoing
- Discovery Map Update (ISWS)
- Discovery Report which will include new hydrology and hydraulic study needs (ISWS)
- Discovery Map and Report posted on the web site (Jan 2019)
- FEMA Region will evaluate information for prioritization of future projects (FFY2019)
- Webinars let us know your interest



Complete exit survey.





Questions?





Break out session: Gather information on flood study and mapping needs

- streams where the effective study/ mapping does not reflect existing conditions
- streams where base flood elevations are needed
- areas of growth where more detailed flood study data is needed
- available technical data to support hydrologic and hydraulic studies
- restrictive bridges, culverts or other structures
- overtopped roads
- dams
- areas of stream erosion
- Ievees and Ievee like structures and failures
- locations of critical facilities
- areas of mitigation interest
- flood photos, high water marks, reports of past flooding

